

Cytopyright State of Victoria. No part of this publication may be reproduced except as permitted by the Copyright Act 1968 (Cth), to comply with a statutory requirement or pursuant to a written agreement. The information is only valid at the time and in the form obtained from the LANDATA REGD TM System. None of the State of Victoria, its agents or contractors, accepts responsibility for any subsequent publication or reproduction of the information.

The Victorian Government acknowledges the Traditional Owners of Victoria and pays respects to their ongoing connection to their Country, History and Culture. The Victorian Government extends this respect to their Elders,

REGISTER SEARCH STATEMENT (Title Search) Transfer of Land Act 1958

Page 1 of 1

VOLUME 09968 FOLIO 316

Security no : 124098295779Q Produced 14/06/2022 01:34 PM

LAND DESCRIPTION

Lot 22 on Plan of Subdivision 219848G. PARENT TITLE Volume 09900 Folio 047 Created by instrument LP219848G 10/08/1990

REGISTERED PROPRIETOR

Estate Fee Simple
Sole Proprietor
SPI POWERNET PTY LTD of LEVEL 31, 2 SOUTHBANK BOULEVARD SOUTHBANK VIC 3006
AH046050U 18/02/2010

ENCUMBRANCES, CAVEATS AND NOTICES

Any encumbrances created by Section 98 Transfer of Land Act 1958 or Section 24 Subdivision Act 1988 and any other encumbrances shown or entered on the plan or imaged folio set out under DIAGRAM LOCATION below.

DIAGRAM LOCATION

SEE LP219848G FOR FURTHER DETAILS AND BOUNDARIES

ACTIVITY IN THE LAST 125 DAYS

NIL

-----END OF REGISTER SEARCH STATEMENT-----

Additional information: (not part of the Register Search Statement)

Street Address: 27 PELMET CRESCENT THOMASTOWN VIC 3074

DOCUMENT END

Title 9968/316 Page 1 of 1

Imaged Document Cover Sheet

The document following this cover sheet is an imaged document supplied by LANDATA®, Secure Electronic Registries Victoria.

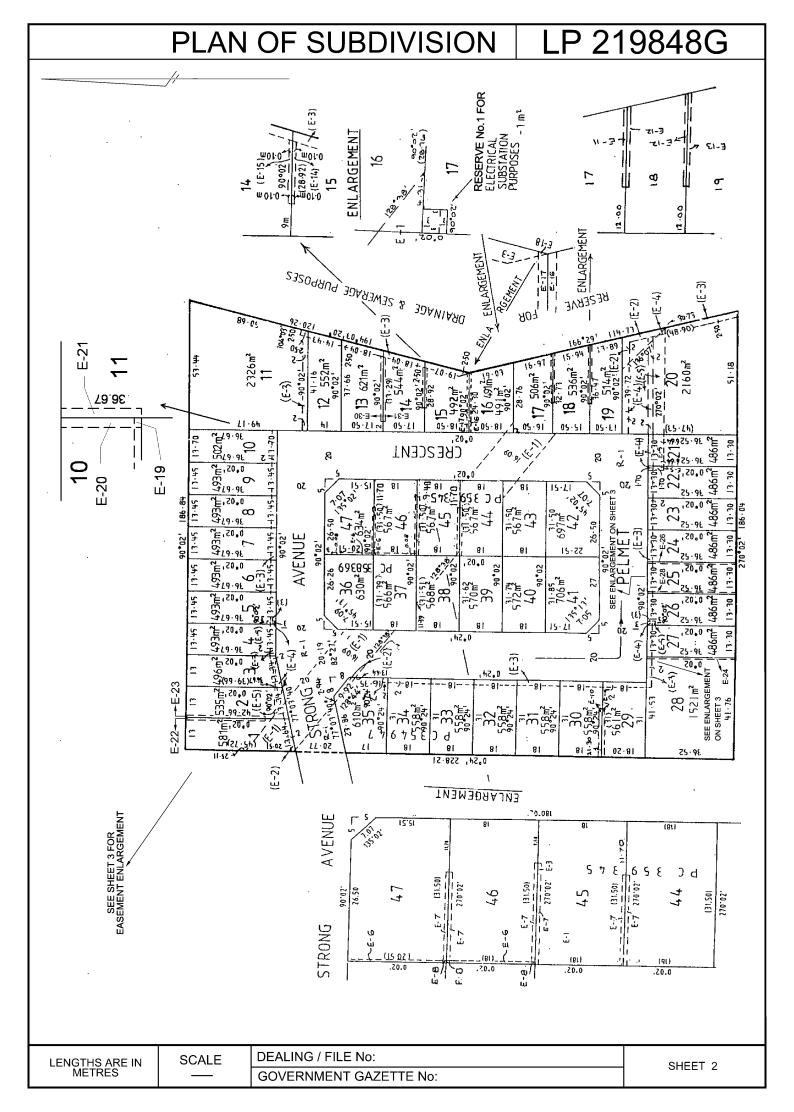
| Document Type | Plan |
|------------------------------|------------------|
| Document Identification | LP219848G |
| Number of Pages | 6 |
| (excluding this cover sheet) | |
| Document Assembled | 14/06/2022 13:36 |

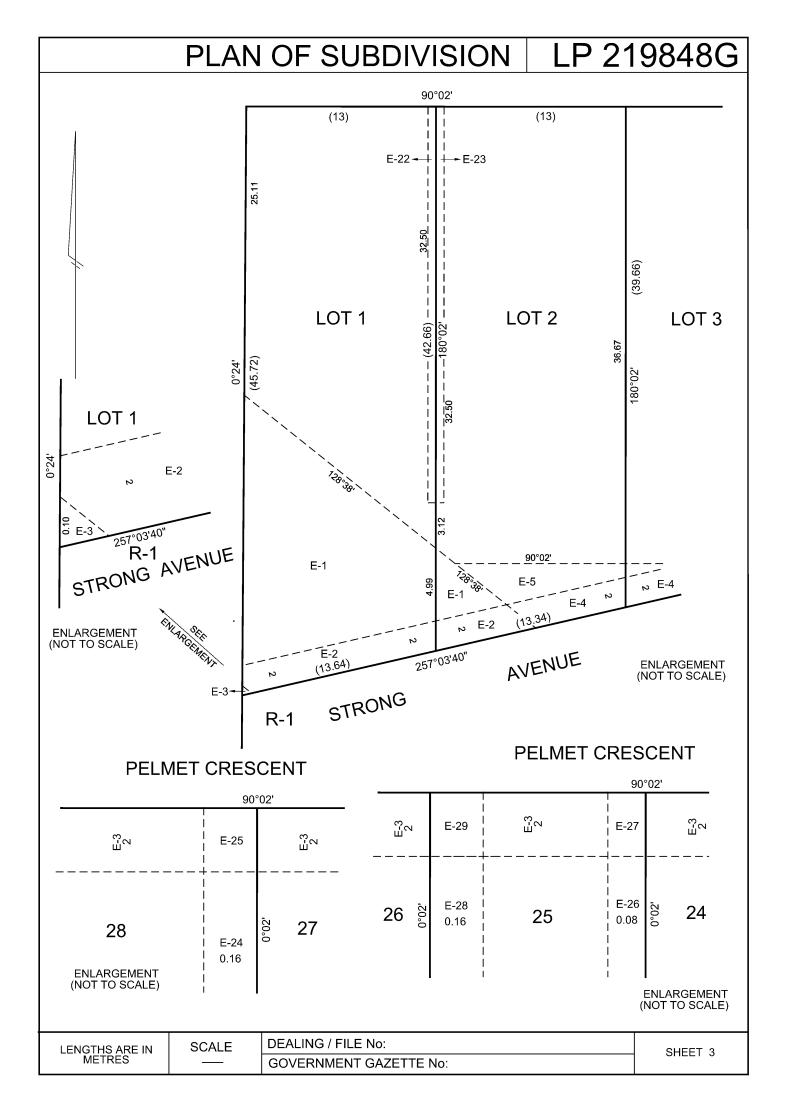
Copyright and disclaimer notice:

© State of Victoria. This publication is copyright. No part may be reproduced by any process except in accordance with the provisions of the Copyright Act 1968 (Cth) and for the purposes of Section 32 of the Sale of Land Act 1962 or pursuant to a written agreement. The information is only valid at the time and in the form obtained from the LANDATA® System. None of the State of Victoria, LANDATA®, Secure Electronic Registries Victoria Pty Ltd (ABN 86 627 986 396) as trustee for the Secure Electronic Registries Victoria Trust (ABN 83 206 746 897) accept responsibility for any subsequent release, publication or reproduction of the information.

The document is invalid if this cover sheet is removed or altered.

EDITION 17 PLAN OF SUBDIVISION NO. LP 219848G Location of Land KEELBUNDOORA -Parish: PLAN APPROVED / REGISTERED: 10/08/1990 Crown Portion: 22 (PART) MUNICIPALITY: WHITTLESEA LTO base record: **DCMB** Last Plan Reference: LP216281 Title Reference: Vol. 9900 Fol 047 Depth Limitation: Notations: THIS EDITION HAS BEEN Easement Information PREPARED BY THE E - Encumbering Easement A - Appurtenant Easement R - Road VICTORIAN LAND TITLES **OFFICE** Width Origin Land benefitted/In favour Checked by Fasement Purpose/Authority Reference E-1 & E-2 Inst. 2527717 Transmission of See Plan S.E.C. of Vic. Electricity E-2, E-3, E-4, See Plan Drainage & This Plan Lots on this Plan E-18, E-25, Date 14/12/98 Sewerage E-27 & E-29 See Plan This Plan E-4 & E-5 Powerline Purposes S.E.C. of Vic. Assistant Registrar of vide Section 103B Titles of the SEC ACT Notations: * TO PROVIDE STRUCTURAL E-6 & E-8 Partywall 0.08 T424231A Land in PC358369Q SUPPORT THROUGH FOUNDATIONS AND COLUMNS TO E-7 & E-8 80.0 Partywall T836682X Adjoining Lots WALLS, FLOORS AND CEILINGS OF THE ERECTED OR PROPOSED 0.08 E-9 Partywall V717586N **LOT 30** BUILDING OF THE LAND BENEFITTED. E-10 Partywall 0.08 V787587K **LOT 29** AN APPURTENANT EASEMENT FOR SUPPORT PURPOSES, IN R-1 Way, Drainage, See Plan This Plan Lots on this Plan FAVOUR OF LOT 25 ON THIS PLAN Sewerage, & supply HAS BEEN CREATED IN AQ071016Y BEING 0.08 METRES WIDE of Electricity, Water and Gas ાક W 8245564 W 824557 R LOT PARTY WALL PARTY WALL PARTY WALL 0.08 E - 11 ABUTTING LOTS 40.0 E - 12 E - 13 4.48 W 87 4558 N 105 18 PARTY WALL 0.10 E-14 X800858N **LOT 14** PARTY WALL. 0.10 X800859A LOT 15 E-15 **PARTYWALL** E-16 0.08 AB231103V LOT 15 ON THIS PLAN E-17 & E-18 **PARTYWALL** 0,08 LOT 16 ON THIS PLAN AB231104T E-19 & E-20 **PARTYWALL** 0.10 AE24536R LOT 11 ON THIS PLAN E-21 **PARTYWALL** 0.10 AE24537P LOT 10 ON THIS PLAN E-22 **PARTYWALL** 0.15 AM206848N LOT 2 ON THIS PLAN E-23 0.15 LOT 1 ON THIS PLAN **PARTYWALL** AM206849L SUPPORT** AN974626L LOT 27 ON THIS PLAN E-24 & E-25 0.16 VOL: 10339 FOL:150 SUPPORT ** 0.08 AQ071015B E-26 & E-27 E-28 & E-29 SUPPORT** 0.16 AQ071017W **LOT 26 ON THIS PLAN** E-30 AR415833S LOT 14 ON THIS PLAN PARTY WALL 0.15 E-31 **PARTY WALL** 0.15 AR415834Q LOT 13 ON THIS PLAN Note: Lots 46 and 47 have an appurtenant right of party wall over part of the land in PC 358369Q LENGTHS ARE IN **SCALE** SHEET SIZE METRES 1:5000 ΑЗ Sheet 1 of 3 Sheets





Delivered by LANDATA®, timestamp 14/06/2022 13:36 Page 4 of 6

MODIFICATION TABLE

RECORD OF ALL ADDITIONS OR CHANGES TO THE PLAN

LP219848G

| DATE TIME | NUMBER | 2. 2. 2. 2. 2. 2. 2. 2. 2. 2. 2. 2. 2. 2 | Consolidation PC354947W 3 | Rectification PC354947W 4 | Consolidation PC358369Q 5 | Removal of Easement T424231A 6 | Creation of Easement T424231A 6 | reation & Removal of Easement T836682X 7 | Consolidation PC359345 8 | Creation of Easement V717586N (4-12-48 9 | Creation of Easement V717586N 14-12-48 9 ZM | |
|-------------------------------|----------------|------------------------------------------|---------------------------|---------------------------|---------------------------|--------------------------------|---------------------------------|------------------------------------------|--------------------------|------------------------------------------|---------------------------------------------|-----------|
| MODIFICATION | Amendment | | Consolidation | Rectification | Consolidation | Removal of Easement | | Creation & Removal of Easement | Consolidation | Creation of Easement | Creation of Easement | |
| LAND / PARCEL / IDENTIFIER | Girano | | | | | , | | | | | , | |
| AFFECTED LAND / PARCEL | Lots 13, 15 to | 19, 36 to 41 | Lots 33 to 35 | E-1 & E-2 | Lots 36 & 37 | Lots 36, 37 & 46 | Lots 46 & 47 | Lots 44 to 47 | Lots 44 & 45 | Lot 29 | Lot 30 | CANTINUED |

Delivered by LANDATA®, timestamp 14/06/2022 13:36 Page 5 of 6

MODIFICATION TABLE

RECORD OF ALL ADDITIONS OR CHANGES TO THE PLAN

LP219848G PLAN NUMBER

| ASSISTANT REGISTRAR OF TITLES | M. | | The same of the sa | | Tike 1 | THE STATE OF THE PARTY OF THE P | | | 1 | J. | A.M. |
|-------------------------------------|---------------------|---------------------|--------------------------------------------------------------------------------------------------------------------------------------------------------------------------------------------------------------------------------------------------------------------------------------------------------------------------------------------------------------------------------------------------------------------------------------------------------------------------------------------------------------------------------------------------------------------------------------------------------------------------------------------------------------------------------------------------------------------------------------------------------------------------------------------------------------------------------------------------------------------------------------------------------------------------------------------------------------------------------------------------------------------------------------------------------------------------------------------------------------------------------------------------------------------------------------------------------------------------------------------------------------------------------------------------------------------------------------------------------------------------------------------------------------------------------------------------------------------------------------------------------------------------------------------------------------------------------------------------------------------------------------------------------------------------------------------------------------------------------------------------------------------------------------------------------------------------------------------------------------------------------------------------------------------------------------------------------------------------------------------------------------------------------------------------------------------------------------------------------------------------------|----------------------|----------------------|--------------------------------------------------------------------------------------------------------------------------------------------------------------------------------------------------------------------------------------------------------------------------------------------------------------------------------------------------------------------------------------------------------------------------------------------------------------------------------------------------------------------------------------------------------------------------------------------------------------------------------------------------------------------------------------------------------------------------------------------------------------------------------------------------------------------------------------------------------------------------------------------------------------------------------------------------------------------------------------------------------------------------------------------------------------------------------------------------------------------------------------------------------------------------------------------------------------------------------------------------------------------------------------------------------------------------------------------------------------------------------------------------------------------------------------------------------------------------------------------------------------------------------------------------------------------------------------------------------------------------------------------------------------------------------------------------------------------------------------------------------------------------------------------------------------------------------------------------------------------------------------------------------------------------------------------------------------------------------------------------------------------------------------------------------------------------------------------------------------------------------|------------------------|----------------------|----------------------|----------------------|----------------------------------------------|
| EDITION NUMBER | 10 | 10 | 10 | 10 | 10 | 10 | 11 | 7 | 12 | 12 | 13 |
| TIME | | | | | | | | | | | |
| DATE | 13/06/00 | 13/06/00 | 13/06/00 | 13/06/00 | 13/06/00 | 13/06/00 | 10/10/01 | 10/10/01 | 25/04/02 | 22/0//02 | 28/11/05 28/11/05 |
| DEALING NUMBER | W824553E | W824554B | W824555X | W824556U | W824557R | W824558N | X800858D | X 80 08 59 A | AB231103V | AB231104T | AE24536R AE24537P |
| MODIFICATION | REMOVAL OF EASEMENT | REMOVAL OF EASEMENT | REMOVAL OF EASEMENT | CREATION OF EASEMENT | CREATION OF EASEMENT | CREATION OF EASEMENT | . CREATION OF EASEMENT | CREATION OF EASEMENT | CREATION OF EASEMENT | CREATION OF EASEMENT | CREATION OF EASEMENT CREATION OF EASEMENT |
| LAND / PARCEL / IDENTIFIER CREATED | | | | | | | | · | E-16 | E-17 &E-18 | |
| AFFECTED LAND / PARCEL | LOT 17 | LOT 18 | LOT 19 | LOT 17 | LOT 18 | LOT 19 | LOT 15 | T01.14 | LOT 16 | LOT 15 | LOT 10 LOT 11 |

MODIFICATION TABLE

RECORD OF ALL ADDITIONS OR CHANGES TO THE PLAN

PLAN NUMBER LP219848G

WARNING: THE IMAGE OF THIS DOCUMENT OF THE REGISTER HAS BEEN DIGITALLY AMENDED. NO FURTHER AMENDMENTS ARE TO BE MADE TO THE ORIGINAL DOCUMENT OF THE REGISTER.

| NO FURTHER AMENDMENTS ARE TO BE MADE TO THE ORIGINAL DOCUMENT OF THE REGISTER. | | | | | | |
|--------------------------------------------------------------------------------|--------------------------------------|----------------------------------------|-------------------|----------|-------------------|-------------------------------------|
| AFFECTED LAND/PARCEL | LAND/PARCEL IDENTIFIER CREATED | MODIFICATION | DEALING NUMBER | DATE | EDITION NUMBER | ASSISTANT REGISTRAR OF TITLES |
| LOT 1 | E-22 | CREATION OF EASEMENT | AM206848N | 25/09/15 | 14 | CV |
| LOT 2 | E-23 | CREATION OF EASEMENT | AM206849L | 25/09/15 | 14 | CV |
| LOT 28 | E-24 & E-25 | CREATION OF EASEMENT | AN974626L | 26/06/17 | 15 | L.D.R |
| LOT 25 | E-26 & E-27 | CREATION OF EASEMENT | AQ071015B | 24/07/17 | 16 | L.D.R |
| LOT 25 | E-28 & E-29 | CREATION OF EASEMENT | AQ071017W | 24/07/17 | 16 | L.D.R |
| LOT 25 | | APPURTENANT EASEMENT NOTATION ADDED | AQ071016Y | 24/07/17 | 16 | L.D.R |
| LOT 13 | E-30 | CREATION OF EASEMENT | AR415833S | 04/09/18 | 17 | GA |
| LOT 14 | E-31 | CREATION OF EASEMENT | AR415834Q | 04/09/18 | 17 | GA |
| | | | | | | |
| | | | | | | |
| | | | | | | |
| | | | | | | |
| | | | | | | |
| | | | | | | |
| | | | | | | |
| | | | | | | |
| | | | | | | |



Cytopyright State of Victoria. No part of this publication may be reproduced except as permitted by the Copyright Act 1968 (Cth), to comply with a statutory requirement or pursuant to a written agreement. The information is only valid at the time and in the form obtained from the LANDATA REGD TM System. None of the State of Victoria, its agents or contractors, accepts responsibility for any subsequent publication or reproduction of the information.

The Victorian Government acknowledges the Traditional Owners of Victoria and pays respects to their ongoing connection to their Country, History and Culture. The Victorian Government extends this respect to their Elders, past present and emerging.

REGISTER SEARCH STATEMENT (Title Search) Transfer of Land Act 1958

Page 1 of 1

VOLUME 07293 FOLIO 478

Security no : 124098296000A Produced 14/06/2022 01:37 PM

LAND DESCRIPTION

Lot 1 on Title Plan 865439Q (formerly known as part of Section 22 Parish of Keelbundora). PARENT TITLE Volume 05860 Folio 975 Created by instrument 2227790 06/07/1949

REGISTERED PROPRIETOR

Estate Fee Simple
Sole Proprietor
GPU POWERNET PTY LTD of LEVEL 8 1 SPRING STREET MELBOURNE 3000
V124589S 02/12/1997

ENCUMBRANCES, CAVEATS AND NOTICES

Any encumbrances created by Section 98 Transfer of Land Act 1958 or Section 24 Subdivision Act 1988 and any other encumbrances shown or entered on the plan set out under DIAGRAM LOCATION below.

DIAGRAM LOCATION

SEE TP865439Q FOR FURTHER DETAILS AND BOUNDARIES

ACTIVITY IN THE LAST 125 DAYS

NIL

DOCUMENT END

Title 7293/478 Page 1 of 1

Imaged Document Cover Sheet

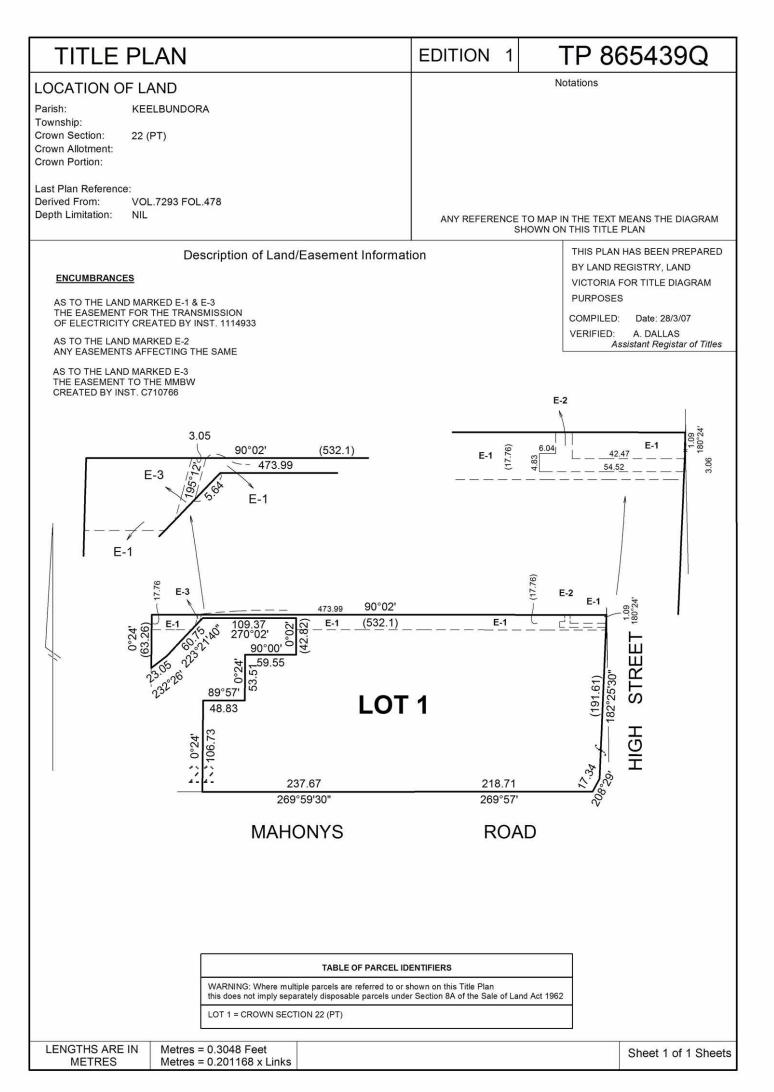
The document following this cover sheet is an imaged document supplied by LANDATA®, Secure Electronic Registries Victoria.

| Document Type | Plan |
|------------------------------|------------------|
| Document Identification | TP865439Q |
| Number of Pages | 1 |
| (excluding this cover sheet) | |
| Document Assembled | 14/06/2022 13:41 |

Copyright and disclaimer notice:

© State of Victoria. This publication is copyright. No part may be reproduced by any process except in accordance with the provisions of the Copyright Act 1968 (Cth) and for the purposes of Section 32 of the Sale of Land Act 1962 or pursuant to a written agreement. The information is only valid at the time and in the form obtained from the LANDATA® System. None of the State of Victoria, LANDATA®, Secure Electronic Registries Victoria Pty Ltd (ABN 86 627 986 396) as trustee for the Secure Electronic Registries Victoria Trust (ABN 83 206 746 897) accept responsibility for any subsequent release, publication or reproduction of the information.

The document is invalid if this cover sheet is removed or altered.





Cytopyright State of Victoria. No part of this publication may be reproduced except as permitted by the Copyright Act 1968 (Cth), to comply with a statutory requirement or pursuant to a written agreement. The information is only valid at the time and in the form obtained from the LANDATA REGD TM System. None of the State of Victoria, its agents or contractors, accepts responsibility for any subsequent publication or reproduction of the information.

The Victorian Government acknowledges the Traditional Owners of Victoria and pays respects to their ongoing connection to their Country, History and Culture. The Victorian Government extends this respect to their Elders,

REGISTER SEARCH STATEMENT (Title Search) Transfer of Land Act 1958

Page 1 of 1

VOLUME 10327 FOLIO 614

Security no : 124098296568H Produced 14/06/2022 01:49 PM

LAND DESCRIPTION

Lot 2 on Plan of Subdivision 401440L.
PARENT TITLES:
Volume 04968 Folio 486 Volume 07290 Folio 826
Created by instrument PS401440L 28/05/1997

REGISTERED PROPRIETOR

Estate Fee Simple
Sole Proprietor
GPU POWERNET PTY LTD of LEVEL 8 1 SPRING ST. MELBOURNE 3000
V124589S 02/12/1997

ENCUMBRANCES, CAVEATS AND NOTICES

Any encumbrances created by Section 98 Transfer of Land Act 1958 or Section 24 Subdivision Act 1988 and any other encumbrances shown or entered on the plan set out under DIAGRAM LOCATION below.

DIAGRAM LOCATION

SEE PS401440L FOR FURTHER DETAILS AND BOUNDARIES

ACTIVITY IN THE LAST 125 DAYS

NIL

DOCUMENT END

Title 10327/614 Page 1 of 1

Imaged Document Cover Sheet

The document following this cover sheet is an imaged document supplied by LANDATA®, Secure Electronic Registries Victoria.

| Document Type | Plan |
|------------------------------|------------------|
| Document Identification | PS401440L |
| Number of Pages | 3 |
| (excluding this cover sheet) | |
| Document Assembled | 14/06/2022 13:53 |

Copyright and disclaimer notice:

© State of Victoria. This publication is copyright. No part may be reproduced by any process except in accordance with the provisions of the Copyright Act 1968 (Cth) and for the purposes of Section 32 of the Sale of Land Act 1962 or pursuant to a written agreement. The information is only valid at the time and in the form obtained from the LANDATA® System. None of the State of Victoria, LANDATA®, Secure Electronic Registries Victoria Pty Ltd (ABN 86 627 986 396) as trustee for the Secure Electronic Registries Victoria Trust (ABN 83 206 746 897) accept responsibility for any subsequent release, publication or reproduction of the information.

The document is invalid if this cover sheet is removed or altered.

STAGE No.

LTO USE ONLY **EDITION**

PLAN NUMBER **PS** 401440L

PLAN OF SUBDIVISION UNDER SECTION 35,0F THE SUBDIVISION ACT 1988

LOCATION OF LAND

PARISH: KEELBUNDORA

TOWNSHIP:

SECTION:

CROWN ALLOTMENT:

CROWN PORTION: 22 (PART)

LTO BASE RECORD: CHART 95 (2856)
TITLE REFERENCES: VOL. 7290 FOL. 826
& VOL. 4968 FOL. 486

LAST PLAN REFERENCE/S:

POSTAL ADDRESS:

17, 21, 23 HIGH STREET (At time of subdivision) THOMASTOWN 3074

AMG Co-ordinates

(of approx centre of land in plan)

ZONE: 55

VESTING OF ROADS AND/OR RESERVES

Roads and reserves vest in the council/body/person named when the appropriate vesting date is recorded or transfer registered.

IDENTIFIER COUNCIL/BODY/PERSON NIL NIL

COUNCIL CERTIFICATION AND ENDORSEMENT

Council Name: WHITTLESEA CITY COUNCIL

Ref: 143837

- A This is a plan under section 35 of the Subdivision Act 1988 which does not create any additional lots.
- B This plan is exempt from Part 3 of the Subdivision Act 1988.
- →C This is a plan under section 35 of the Subdivision Act 1988 which creates (an).
- D It is certified under section 6 of the Subdivision Act 1988.
- E It is certified under section 11 (7) of the Subdivision Act 1988.
- F Date of original certification under section 6.
- G This is a Statement of Compliance under section 21 of the Subdivision Act 1988.

(Council delegate)

-(Council seal)

(Date of Certification) 31.12.96

NOTATIONS

STAGING This is/is not a staged subdivision. Planning Permit No.

DEPTH LIMITATION DOES NOT APPLY

LOT 1 ONLY IS THE RESULT OF THIS SURVEY

AREA OF LOT 2 OBTAINED BY DEDUCTION FROM TITLE

Survey: This plan is/is not based on survey.

To be completed where applicable.

This survey has been connected to permanent marks no.s

In Proclaimed Survey Area No.

All the land is to be acquired free from all encumbrances other than any easements specified on this plan.

EASEMENT INFORMATION

Easements marked (+) are created upon registration of this plan.

Easements marked (•) are created when the appropriate vesting date is recorded or transfer registered.

Easements marked (#) are removed when the appropriate vesting date is recorded or transfer registered.

LEGEND A - Appurtenant Easement E - Encumbering Easement R - Encumbering Easement (Road) Symbol Easement Purpose Width Origin Land Benefited/In Favour Of Reference SEE SHEET 2 FOR EASEMENT DETAILS

LTO USE ONLY

STATEMENT OF COMPLIANCE/ EXEMPTION STATEMENT

RECEIVED

DATE: 7 / 2 / 97

LTO USE ONLY

PLAN REGISTERED

TIME 9 am

DATE 28 / 5 / 97

Assistant Registrar of Titles

SHEET 1 OF 3 SHEETS

ENGINEERS . SURVEYORS TOWN PLANNERS
ENVIRONMENTAL CONSULTANTS 39 Park Street, South Melbourne 3205.

Fisher Stewart Tel (03) 9694 1200 Fax (03) 9694 1211

LICENSED SURVEYOR (PRINT) ALAN EDWARD ROLLEY

SIGNATURE DATE / / BEF 3952A

VERSION B

DATE 31 / 12 / 96

COUNCIL DELEGATE SIGNATURE ORIGINAL SHEET SIZE АЗ

PLAN OF SUBDIVISION UNDER SECTION 35% OF THE SUBDIVISION ACT 1988

STAGE No.

PLAN NUMBER

PS 401440 L

| Symbol | Easement Reference | Purpose | Width (Metres) | Origin | Land Benefited/In Favour Of |
|--------|-----------------------|--------------------------------------------|-------------------|---------------------------------------------------------------------------------|------------------------------------------|
| , | E-1 | Transmission of Electricity | See Plan | Inst. 1621119 | SECV |
| | E-2 | Sewerage | 3-06 | C/E C710766 | ммвъ |
| | E-3 | Sewerage | 3.06 | C/E 942249 | ммвw |
| | E-4 | Drainage | 6.09 | C/E A962184 | ммвw |
| | E-S | Transmission of Electricity | 15.77 | Inst. 1114933 | SECV |
| | E-6 | Any Easement | See Plan | See C/T Vol. 7290 Fol. 826 | Unspecified |
| + | E-7 | + Carriageway | See Plan | This Plan | Lot 2 on this Plan |
| + | E-8 | + Powerline | See Plan | This Plan - Sec. 44 of the Electricity Industry Act 1993 | Eastern Energy Ltd. |
| + | E-9 | Transmission of Electricity + Powerline | See Plan | Inst. 1621119 This Plan - Sec. 44 of | SECV Eastern Energy Ltd. |
| | : | | | the Electricity Industry Act 1993 | |
| + | E-10 | Transmission of Electricity + Powerline | See Plan | Inst. 1621119 This Plan - Sec. 44 of the Electricity Industry Act 1993 | SECV Eastern Energy Ltd. 2004 120 200 |
| | | Sewerage | | C/E 942249 | ммвъ |
| + | E-11 | Transmission of Electricity + Powerline | See Plan | Inst. 1621119 This Plan - Sec. 44 of the Electricity Industry Act 1993 | SECV Eastern Energy Ltd. |
| | | Drainage | | C/E A962184 | ммвw |
| + | E-12 | Sewerage + Powerline | See Plan | C/E C710766 This Plan - Sec. 44 of the Electricity Industry Act 1993 | MMBW Eastern Energy Ltd |
| | E-13 | Sewerage Transmission of Electricity | See Plan | C/E C710766 Inst. 1114933 | MMBW SECV |
| + | E-14 | Sewerage + Powerline | See Plan | C/E 942249 This Plan - Sec. 44 of the Electricity Industry Act 1993 | MMBW Eastern Energy Ltd. |
| + | E-15 | Drainage + Powerline | See Plan | C/E A962184 This Plan - Sec. 44 of the Electricity Industry Act 1993 | MMBW Eastern Energy Ltd. |
| + | E-16 | Transmission of Electricity + Powerline | See Plan | Inst. 1114933 This Plan - Sec. 44 of the Electricity Industry Act 1993 | SECV Eastern Energy Ltd |
| | E-17 | Transmission of Electricity | See Plan | Inst. 1791270 | SECV |

ENGINEERS • SURVEYORS
TOWN PLANNERS
ENVIRONMENTAL CONSULTANTS
39 Park Street, South Melbourne 3205.
G.P.O. Box 5175AA, Melbourne 3001.
Tel (03) 9694 1200 Fax (03) 9694 1211

10 20 30 40 50 60 70 80 90 100 110 120 130 140 150mm

| | ORIGINAL | MAN EDVARD DOLLEY | SHEET 2 OF 3 SHEETS |
|-----------------------|---------------|---------------------------------------------|----------------------------|
| | SCALE SHEET | LICENSED SURVEYOR (PRINT)ALAN EDWARD ROLLEY | |
| 0 | SIZE | SIGNATURE DATE / / | DATE 31 / 12 / 96 |
| LENGTHS ARE IN METRES | A3 | DES DOEDA MEDOLOM D | COUNCIL DELEGATE SIGNATURE |